AGENDA

Drainage District 11 Landowner Meeting Wednesday, August 03, 2022, 10:00 A.M.

This meeting will be held electronically and in-person.

To access the meeting call: 1-(312)-626-6799, when prompted enter meeting ID code: 820 7567 2007

You can also access the meeting online at:

https://us02web.zoom.us/j/82075672007

- 1. Open Meeting
- 2. Approve Agenda
- 3. Introductions/Attendance
- 4. DD 11 WO 331 Discuss W Possible Action Investigation Summary

Documents:

DD 11 WO 331 INVESTIGATION SUMMARY.PDF DD11 INVESIGATION RESULTS.PDF INVESTIGATION MAP-WO-331-CGA PLAN.PDF

- 5. Comments/Discussion
- 6. Possible Action
- 7. Other Business
- 8. Adjourn Meeting

Drainage District:

#11

Investigation/Repair Summary:

- Employee of landowner in town of Buckeye reported broken tile intake in Block 10.
- Visual observation found a 3 foot +/- diameter blowout/sinkhole around the 12 inch metal intake on Main tile with water visible swirling in intake above the Main tile itself.
- Downstream of intake in Block 10, there are several large maple trees in close proximity of the assumed Main tile route.

Contractor Time and Materials (spent while CGA was on-site):

None as only visual observation was performed.

Additional Actions Recommended:

Based on the swirling water and the blowout/sinkhole around the intake, it appears that the Main tile is restricted downstream of the intake. Due to the type and proximity of the trees, this is probably due to tree roots plugging the Main tile. Moving forward, it is our recommendation that the District Trustees proceed with one of the following actions:

- Verify that the roots are the cause of the Main tile restriction either through CCTV or location/excavation
 of the Main tile at intervals and perform repairs as needed based on these results.
 OR
- Assume that tree roots are the cause of the Main tile restriction and have all trees within 50 feet of the Main tile removed and the remaining stumps treated along with replacing the Main tile that is restricted.


It is our opinion that the costs of either of these options should be low enough that an Engineer's Report is not required by Iowa Code.





Drainage Work Order Request For Repair Hardin County

Work Order #: W000000331 Drainage District: DDs\DD 11 (51024) Sec-Twp-Rge: 23-88-22 Qtr Sec: Location/GIS: 88-22-23-330-002 Requested By: Brooke Contact Phone: (515) 855-8014 Contact Email: Landowner(if different):	
Sec-Twp-Rge: 23-88-22 Qtr Sec: Location/GIS: 88-22-23-330-002 Requested By: Brooke Contact Phone: (515) 855-8014 Contact Email:	
Location/GIS: 88-22-23-330-002 Requested By: Brooke Contact Phone: (515) 855-8014 Contact Email:	
Requested By: Brooke Contact Phone: (515) 855-8014 Contact Email:	
Contact Phone: (515) 855-8014 Contact Email:	
Contact Email:	
Contact Email:	
· · · · · · · · · · · · · · · · · · ·	
Description: DD 11 WO 331- Mid State Milling reports a broken tile intake on the west side of their building.	
Repair labor, materials and equipment	
Repaired By: Date:	
Please reference work order # and send statement for services to: Hardin County Auditor's Office	
Attn: Drainage Clerk 1215 Edgington Ave, Suite 1	
Eldora, IA 50627	
Phone (641) 939-8111	
Fax (641) 939-8245	
For Office Use Only	
Approved: Date:	

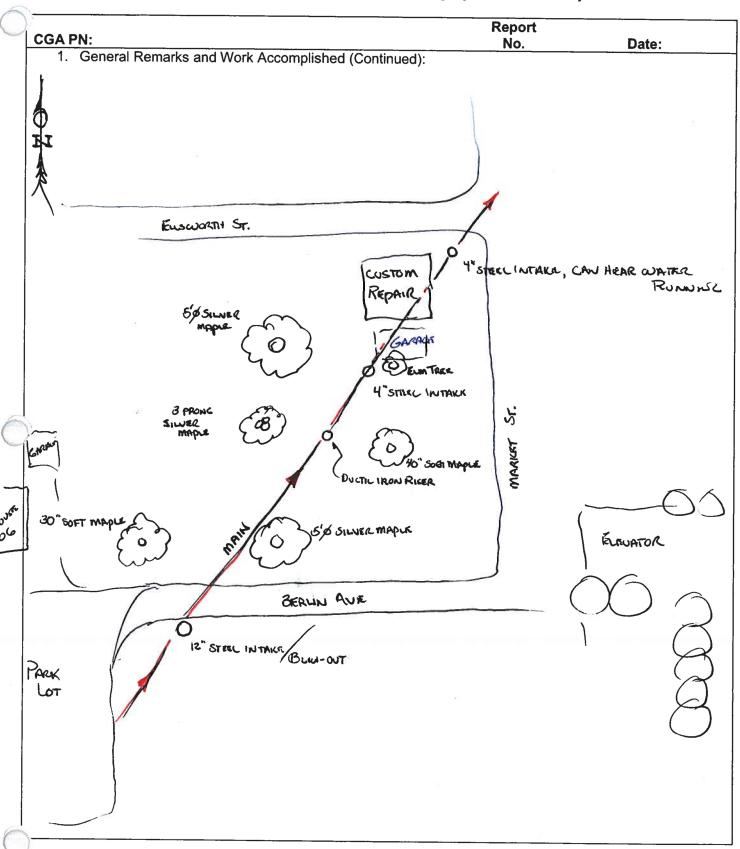


Inspector's Project Diary Project: DOIL HARDIN Co. City OF BUCKEYE WO#33 **Days** Report CGA PN: Proj. Mgr. √ Charged: No. Contractor: Date: 5/11/27 WED LER GAUNTINE Superintendent: **Weather Conditions:** Precip.! Temp. Hi: 92 ° HOT, Humip 2 days day Temp. Low: 70° INSPECTOR: RANDY B. Contractor: Time Arrived: 12:30 Time Left: 1:00 Time Arrived: Time Left: 1. General Remarks and Work Accomplished: ADRIVED C 12" STREEL RISER @ NE CORNER OF SEMI PARKING LOT. Suck Hour 3'S AROUMD RISKE, WATTER OUTER TOP OF CLAY MAIN, SWIRLING. IT HAS BLOCKAGE downstream. BIG 4'+ & IMPLE TREES IN LOT downstream PRISTER AND 2 MORE STEEL 4" INTAKES TO SW QUAD. OF STEETS I'M GURR TILR IS LOADED WITH TREE ROOTS, BACKING UP WATER CAUSING BLOW-OUT @ 12" INTAILE. Remove Trees, Riplace The, NOT CHEAPOR EASY FIX FIX, REPLACE INTAKE BROOKE: 515-855-8014; SHE SHID WATER PONDS IN GRASS AREA AND FORMED SIMPLHOUE. 2. Changes or Extra Work Ordered: Test Samples Taken: 4. Visitors to Site: 5. Other Work Crews or Project (utilities, subcontractors, etc.) and Work Done: Attachments (total sheets attached 0):

Clapsaddle-Garber Associates, Inc. Consulting Engineers P.O. Box 754 Marshalltown, IA 50158


Thspector
Distribution: Project Mgr. (Original), Inspector (Copy)
Form 9753


Inspector's Project Diary (continued)



Clapsaddle-Garber Associates, Inc. Consulting Engineers P.O. Box 754 Marshalltown, IA 50158

INTAKE ON S. SIDE BERLINST. AND NE COR SEM; PARK LOT









· LOCKING DOWNSTREAM @ INTAKE BY SW COR. GARAGE

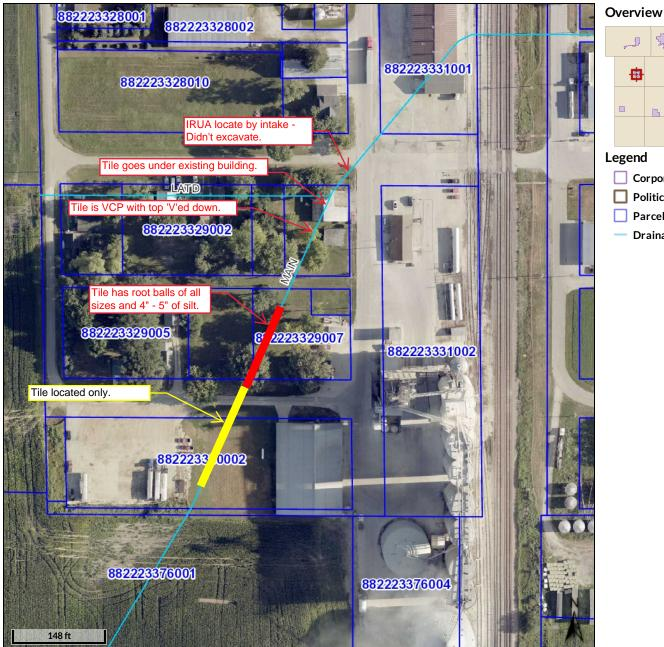
· LOUKING UPSTREAM FROM INTAKE @ SW COR. GARAGE



INTAKE @ SW COR. EUSWORTH AND MARIGET ST.



Beacon[™] Hardin County, IA





- Corporate Limits
- Political Township
- Parcels
- **Drainage Tiles**

Disclaimer: The maps included in this website do not represent a survey and are compiled from official records, including plats, surveys, recorded deeds, and contracts, and only contain information required for government purposes. No warranties, expressed or implied, are provided for the data herein, its use or its interpretation. Hardin County assumes no responsibility for use or interpretation of the data. Any person that relies on any information obtained from this site does so at his or her own risk. All critical information should be independently verified.

Date created: 7/20/2022 Last Data Uploaded: 7/19/2022 10:49:50 PM

WO #331 DD #11

